

Conference

22-24 FEBRUARY 2021

CAIRO, EGYPT

Capacity Development Progress in North Africa

Enhancing Land Management, Land Development and Construction

Capacity Development Analysis in Egypt

Prof. Dr. Heba Allah Khalil, Cairo University

hebakhalil@eng.cu.edu.eg

A Study done in Collaboration with Prof. Dr. Doaa El-Sherif









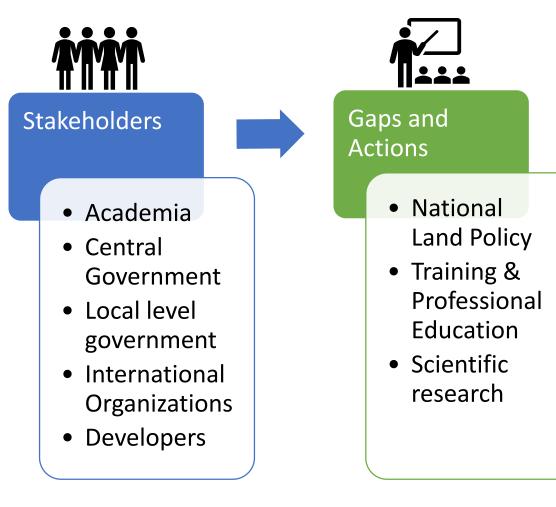




INTRODUCTION OF THE TOPIC AND MAIN MESSAGE(S)

The specific objective was to tackle the following questions:

- What fields are likely to improve land governance in Egypt?
- What are the needs of the different stakeholders?
- What are the needs of professionals?
- What are the specific needs of academic training, continuing education and research?
- Who are the potential development partners to help develop capacity building program on Land Governance in Egypt?



BACKGROUND INFO

Governorates Egyptian Cabinet **Syndicates** Ministries (landowners) **Ministries and Authorities** Ministries (Having Control on Land) State Assets Management Committee Ministry of Defense Districts NCPSLU **City & Villages Councils** ISDF Real Estate Registration Office Ministry of Investment Real Estate Taxation Authority **Real Estate Registration Office Egyptian Survey Authority** Governorates & local Authorities Secondary Army Survey Authority GOPP NSDI GAGS NARSS **Primary** GARPAD CAPMAS **Egyptian National Railways** Banks General Authority for Tourism Development **Donor Agencies** Egyptian Survey Authority Industrial Development Authority Governorates Housing Cooperatives (Associations) Cities' Councils Ministry of Defense NCPSLU Private Sector **Civil Society** ACA Different NGOs at the Individuals Supreme Council for Planning & local level Developers Urban Development Real Estate GOPP Investors Mortgage Companies Ministries (Owning Land)

Who is involved? Stakeholders Mapping Results for Egypt

CONTENT / CASE STUDY / 1

Gaps in Knowledge & Capacity about Land Systems

- Inefficient capacity building programs,
- Lack of coordination,
- Scattered & outdated data,
- Dispersion of knowledge,
- No strategic plans,
- Undocumented data,
- Inadequate legal system.



CONTENT / CASE STUDY / 2

Land Governance Knowledge and Research Gaps, Egypt

Existing Research Efforts

- UNHABITAT, Egypt, under HAYENA project, funded by the Swiss cooperation and implemented under the auspices of GOPP will conduct a pilot project which aims at using its results to scale up policy implications at the national level, influence land and urban development laws and regulations, and produce sound policy papers.
- Soliman, A. (2017) Land Readjustment as a Mechanism for New Urban Land Expansion in Egypt: experimenting participatory inclusive processes, International Journal of Urban Sustainable Development, VOL. 9, NO. 3, 313–332.



Land Governance Knowledge and Research Gaps, Egypt

Exiting Training Programs

- UNHABITAT, Egypt, under HAYENA project, funded by the Swiss cooperation and implemented under the auspices of GOPP (land management, detailed planning, using land readjustment tool, especially for expansion areas, and land-based financing)
- Land management training programs at the Urban Training & Studies Institute (UTI) of the 'HBRC'/ Ministry of Housing.
- Geographic Information Systems (GIS) training program at the UTI in cooperation with GIZ. This program targets Governmental officials working at Informal Areas Development Units at Egyptian Governorates.

	Training Providers				
	SATC	Survey Authority Training Center			
	NWRC	Training Center of the National Water Research Center, Ministry of Water Resources & Irrigation			
	GOPP	General Organization for Physical Planning, MoHUUC			
-	UTI	Urban Training & Studies Institute, of HBRC, MoHUUC			
	CUFE	Faculty of Engineering, Cairo University			
	FURP	Faculty of Urban & Regional Planning, Cairo University			



Proposed Action Plan for Training Courses

Туре	Торіс	Beneficiary	Duration	Provider
	Identifying Adequate Projects for Urban Development	Developers - Private Sector (Developers)	5 –10 days	UTI
Short Courses	How to shorten & speed up procedures Land Registration, Documentation & Expropriation	Real Estate Registration Office Governorates - Survey Specialist	10 –15 days	SATC
	Data Base for Adequate Land for Urban Development	Local Authorities – GOPP - Surveyors	1 Month	SATC
Medium Courses	Mapping Adequate Land Use for Urban Development and Relevant Standards	GOPP	2 Months	UTI - NWRC
	Managing & Maximizing Local Land Resources	Governorates -Local Authorities	1 Month	UTI - NWRC
Under-graduate Courses	Mainstreaming Land Management in Undergraduate curricula	BSc Students	3 – 6 Months	CUFE - FURP
Professional MSc in Engineering	Specialized Curricula in Land Governance	Postgraduate Students	3 – 9 Months	CUFE - FURP
Professional Diplomas	Land Governance	Practitioners working with land (Developers)	3 – 6 Months	UTI

Proposed Training Topics

- GIS Training Module
- Land Management (Postgraduate)
- Land Acquisition & Tenure
- Land Valuation
- Land Governance (under & postgraduate)
 (3 months)
- Land Use Planning (National & City level)
- Land-based Finance,
- Land Readjustment, & Land Value Sharing
- Real Estate Development & Valuation
- Real Estate Assets Management

- Urban Economy
- Urban Management
- Urban Legislations & Laws (under & postgraduate) (6 months)
- Adequate Project for Urban Development
- Data Base for Adequate Land for Urban Development
- Land Use Mapping & Urban Development Standards
- Land Registration, Documentation & Procedures
- Managing & Maximizing Land Resources



- LIS- Land Information Systems
- Real Estate Development
- State Land Management
- Land Governance
- Land Registration Systems
- Geo-Socio Economical Studies
- Standardization
- Regulations
- Software for Developing Land Governance

- Land Stability Mapping
- Monitoring & Evaluation System (land management that leads to performance indicators)
- Changing conventional thinking about Land Management & State Resources
- Methodology for Land Documentation & Tenure in Egypt
- Criteria for Land Use Mapping in Egypt
- Matrix Linking Land Use with Investment Priorities for Year 2030

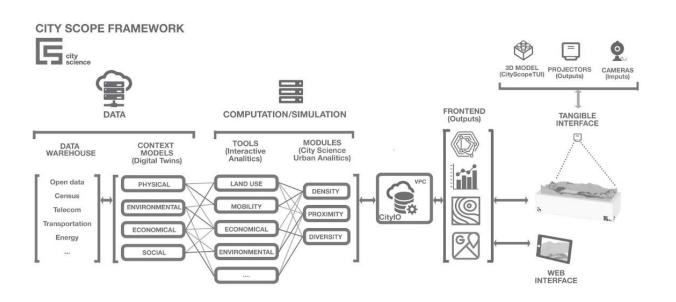


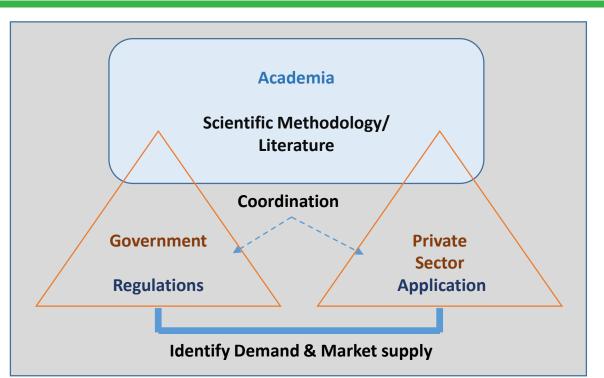
Role of Academia

Coordinating the relation between

the Government & Private Sector

 Development of New Smart tools for Land Governance (City Science Labs)







THANK YOU FOR THE ATTENTION!